BEFORE THE ILLINOIS POLLUTION CONTROL BOARD

IN THE MATTER OF:)	
)	
WATER QUALITY STANDARDS AND)	
EFFLUENT LIMITATIONS FOR THE)	R08-9 Subdocket C
CHICAGO AREA WATERWAY SYSTEM)	(Rulemaking – Water)
AND THE LOWER DES PLAILNES RIVER:)	· · · · ·
PROPOSED AMENDMENTS TO 35 III.	Ĵ	
Adm. Code Parts 301, 302, 303 and 304	ý	
	-	

NOTICE OF FILING

 TO: John Therriault, Assistant Clerk Illinois Pollution Control Board James R. Thompson Center
 100 West Randolph Street, Suite 11-500 Chicago, IL 60601 Attached Service List

PLEASE TAKE NOTICE that I have today filed with the Illinois Pollution Control Board Pre-Filed Testimony of Julia Wozniak, Midwest Generation, Regarding Asian Carp Issues, copy of which is herewith served upon you.

Dated: October 8, 2010

MIDWEST GENERATION, L.L.C.

By /s/ Susan M. Franzetti

One of Its Attorneys

Susan M. Franzetti NIJMAN FRANZETTI LLP 10 South LaSalle Street, Suite 3600 Chicago, IL 60603 (312) 251-5590

SERVICE LIST R08-09

Marie Tipsord, Hearing Officer Illinois Pollution Control Board 100 West Randolph St Suite 11-500 Chicago, IL 60601

Frederick Feldman Ronald Hill Louis Kollias Margaret Conway Metropolitan Water Reclamation District 100 East Erie St Chicago, IL 60611

Roy Harsch Drinker Biddle & Reath LLP 191 N. Wacker Dr. Suite 3700 Chicago, IL 60606-1698

Claire Manning Brown Hay & Stephens LLP 700 First Mercantile Bank Bldg 205 S. Fifth St Springfield, IL 62705-2459

Katherine Hodge Monica Rios Hodge Dwyer Zeman 3150 Roland Avenue Springfield, IL 62705-5776

Robert VanGyseghem City of Geneva 1800 South St Geneva, IL 60134-2203

Jerry Paulsen Cindy Skrukrud McHenry County Defenders 132 Cass Street Woodstock, IL 60098 Deborah J. Williams Stefanie N. Diers Illinois EPA 1021 North Grand Avenue Springfield, IL 62794-9276

Keith Harley Elizabeth Schenkier Chicago Legal Clinic, Inc. 205 West Monroe Street 4th Floor Chicago, IL 60606

Frederick Keady Vermillion Coal Company 1979 Johns Drive Glenview, IL 60025

James Eggen Director of Public Works & Utilities City of Joliet 921 E. Washington St Joliet, IL-60431

W.C. Blanton Husch Blackwell Sanders LLP 4801 Main St Suite 1000 Kansas City, MO 64112

Kay Anderson American Bottoms One American Bottoms Road Sauget, IL 62201

Jack Darin Sierra Club 70 E. Lake St Suite 1500 Chicago, IL 60601-7447

Andrew Armstrong Elizabeth Wallace Office of Illinois Attorney General Environmental Bureau 69 West Washington St. Ste 1800 Chicago, IL 60602

Bernard Sawyer Thomas Granto Metropolitan Water Reclamation District 6001 W. Pershing Rd Cicero, IL 60650-4112

Fredric Andes Erika Powers Barnes & Thornburg LLP 1 North Wacker Dr Suite 4400 Chicago, IL 60606

Lisa Frede Chemical Industry Council of Illinois 1400 E. Touhy Avenue, Suite 110 Des Plaines, IL 60018

Jeffrey C. Fort Ariel J. Tesher Sonnenschein Nath & Rosenthal LLP 7800 Sears Tower 233 S. Wacker Drive Chicago, IL 60606-6404

James L. Daugherty Thorn Creek Basin Sanitary District 700 West End Avenue Chicago Heights, IL 60411

Tracy Elzemeyer American Water Company 727 Craig Road St. Louis, MO 63141 Bob Carter Bloomington Normal Water Reclamation PO Box 3307 Bloomington, IL 61702-3307

Tom Muth Fox Metro Water Reclamation District 682 State Route 31 Oswego, IL 60543

Kenneth W. Liss Andrews Environmental Engineering 3300 Ginger Creek Drive Springfield, IL 62711

Albert Ettinger Jessica Dexter Environmental Law & Policy Center 35 E. Wacker Suite 1300 Chicago, IL 60601

Vicky McKinley Evanston Environmental Board 223 Grey Avenue Evanston, IL 60202

Marc Miller Jamie S. Caston Office of Lt. Governor Pat Quinn Room 414 State House Springfield, IL 62706

Dr. Thomas J. Murphy 2325 N. Clifton St Chicago, IL 60614

Thomas W. Dimond Susan Charles Ice Miller LLP 200 West Madison Street, Suite 3500 Chicago, IL 60606-3417

Irwin Polls Ecological Monitoring and Assessment 3206 Maple Leaf Drive Glenview, IL 60025

James Huff Huff & Huff, Inc. 915 Harger Road, Suite 330 Oak Brook, IL 60523

Mark Schultz Navy Facilities and Engineering Command 201 Decatur Avenue, Bldg. 1A Great Lakes, IL 60088-2801

Stacy Meyers-Glen Openlands 25 E. Washington, Suite 1650 Chicago, IL 60602 Beth Steinhorn 2021 Timberbrook Springfield, IL 62702

Ann Alexander Natural Resources Defense Council Two North Riverside Plaze Suite 2250 Chicago, IL 60606

Cathy Hudzik City of Chicago Mayor's Office of Intergovernmental Affairs 121 North LaSalle Street, Room 406 Chicago, IL 60602

Traci Barkley Prairie Rivers Networks 1902 Fox Drive, Suite 6 Champaign, IL 61820

Lyman C. Welch Alliance for the Great Lakes 17 N. State St., Suite 1390 Chicago, IL 60602

CERTIFICATE OF SERVICE

The undersigned, an attorney, certifies that a true copy of the foregoing Notice of Filing and Pre-Filed Testimony of Julia Wozniak, Midwest Generation, Regarding Asian Carp Issues were filed electronically on October 8, 2010 with the following:

John Therriault, Assistant Clerk Illinois Pollution Control Board James R. Thompson Center 100 West Randolph Street, Suite 11-500 Chicago, IL 60601

and that true copies were mailed by First Class Mail, postage prepaid, on October 8, 2010 to the parties listed on the foregoing Service List.

/s/ Susan M. Franzetti

BEFORE THE ILLINOIS POLLUTION CONTROL BOARD

)

IN THE MATTER OF:

WATER QUALITY STANDARDS AND EFFLUENT LIMITATIONS FOR THE CHICAGO AREA WATERWAY SYSTEM AND THE LOWER DES PLAINES RIVER: PROPOSED AMENDMENTS TO 35 III. Adm. Code Parts 301, 302, 303 and 304)) R08-9) Subdocket C) (Rulemaking - Water))

PRE-FILED TESTIMONY OF JULIA WOZNIAK, MIDWEST GENERATION, REGARDING ASIAN CARP ISSUES

I. INTRODUCTION

My name is Julia Wozniak and I am currently employed as an Environmental Project Manager with Midwest Generation ("MWGen" or "Midwest Generation"). I have previously provided pre-filed testimony in this proceeding which describes my employment and educational background, so I will not repeat all of that information here. (*See* Board Exhibit 364, Docket No. R08-9; "Pre-filed Testimony of Julia Wozniak" dated August 4, 2008). As part of my job responsibilities for the past 26 years (10 years with MWGen and 16 years with ComEd), I have actively participated in state and federal efforts related to policy matters and rulemakings. Midwest Generation has been actively involved as a primary stakeholder in the control efforts to prevent the migration of Asian carp to Lake Michigan.

My testimony will focus on the following areas: (1) the electric barriers installed in the Chicago Area Waterway System (CAWS) to prevent the migration of Asian carp and events regarding their operation which are relevant to this UAA rule-making proceeding; and (2) other on-going efforts by federal and state agencies to stop the spread of invasive aquatic species into and/or out of the Great Lakes.

My testimony presents a brief review of the history and operation of the electric barrier project in the Chicago Sanitary and Ship Canal (CSSC), including the public safety and commercial navigational issues that have arisen from the operation of the electric barriers. This is followed by a discussion of Midwest Generation's role in working cooperatively with government entities to monitor and report on the presence of invasive species in the vicinity of the five MWGen electrical power generating stations along the CSSC and the Lower Des Plaines River, as well as more recent efforts to help government agencies implement additional Asian carp deterrents in the waterway. My testimony also provides a review of events in 2009 and 2010 that have elevated the concern about the migration of Asian carp species through the CSSC and into the Great Lakes. These events include the discovery of Asian carp in closer proximity to, as well as beyond the CSSC electric barriers, and the closing of the CSSC in the area of the electric barriers to all but commercial barge traffic and other large vessels. Midwest Generation's own discovery of the presence of six Asian carp in the Lower Des Plaines River during fish collection efforts in May, 2010 has also resulted in an increased effort on the part of natural resources agencies to capture additional Asian carp downstream of the electric barrier. These more recent developments are particularly relevant to the Board's consideration of the use classification for the CSSC and the Upper Dresden Island Pool (UDIP).

II. OVERVIEW OF PARTICIPATION IN ASIAN CARP CONTROL EFFORTS

Since the late 1990's, initially on behalf of ComEd and thereafter as a MWGen employee, I personally have devoted an extensive amount of time to matters related to the migration of Asian carp in the UAA waterway and the government-led efforts to deter their migration. On behalf of Midwest Generation, I have represented the company as an active member of the Aquatic Nuisance Species Dispersal Barrier Panel (the "Barrier Advisory Panel").

The Barrier Advisory Panel was originally organized by the U.S. Army Corps of Engineers' (USACE) Chicago District in 1996 to guide the construction, operation and maintenance of the first electric barrier in the CSSC, known as the "Aquatic Nuisance Species Dispersal Barrier" or "Barrier I," to prevent the migration of Asian carp and other invasive species. Since the "Barrier I" project's initiation, through its installation and commencement of operations, and continuing thereafter, I have been an active participant in the activities of the Barrier Advisory Panel. Since Barrier I began full operation in 2002, the work of the Barrier Advisory Panel has expanded over the years to also include review of the planning, installation and operation of an additional electric barrier in the CSSC, known as "Barrier IIA," in 2009, and continuing to-date with the development and construction of Barrier IIB. Midwest Generation continues to participate on the Barrier Advisory Panel, which has now been designated as an official advisory/outreach group of the Asian Carp Regional Coordinating Committee ("ACRCC"). The ACRCC was officially established under the authority of section 118 of the Clean Water Act and Executive Order 13340. (See "Asian Carp Control Strategy Framework," dated May, 2010, pp. 7 and 41: http://www.asiancarp.org/Documents/AsianCarpControlStrategyFrameworkMay2010.pdf (last accessed, October 7, 2010))

At the invitation of the U.S. Coast Guard (USCG), Midwest Generation also has been an active participant in the USCG's Safety Work Group. The Safety Work Group was established in early 2008 to try to address the identified safety concerns related to barrier operations. I have and continue to be an active participant in the Safety Work Group on behalf of MWGen.¹ Due to the close proximity of the electric barrier to MWGen's Will County Generating Station, our

¹ The Safety Work Group is regularly attended by eleven stakeholders, including Midwest Generation. Other key partners include the American Waterways Operators, Illinois River Carriers Association, USACE Chicago District, USCG Marine Safety Unit Chicago, USCG Sector Lake Michigan/Captain of the Port Lake Michigan, and the Ninth Coast Guard District.

station personnel and contractors have worked closely with the USACE, the USCG and Illinois Department of Natural Resources (IDNR) to ensure that efforts to deter the migration of Asian carp do not adversely impact MWGen Will County Station operations and that the Station's operations do not in turn interfere with those efforts.

In May 2009, the USACE initiated testing for Asian carp using a relatively new method of sampling the water column for the presence of Environmental DNA or "eDNA", which is species-specific and purportedly can detect the presence of Asian carp in a given waterbody. When positive eDNA samples began to be found in close downstream proximity to the electric barrier zone in July, 2009, it sent up a warning flag that Asian carp were moving upstream more rapidly than expected. When Asian carp eDNA was detected <u>above</u> the existing barriers in October, 2009, it served as the trigger for the planning and implementation of the first of several deliberate efforts by natural resources agencies to actively try to minimize the number of Asian carp in the waterways.

The first planned fish kill effort on the CSSC, termed operation "Silver Screen" by the IDNR, took place in early December, 2009. (For further information, see http://www.asiancarp.org/documents/GLC(2).ppt (last accessed, October 7, 2010)) This action was taken in response to Asian carp eDNA detection both close to as well as upstream of the electric barriers, and was also spurred by the need to bring Barrier IIA down for required maintenance. Midwest Generation was one of the first industries requested by the U.S. EPA and the IDNR to actively participate in the operation Silver Screen planning effort as a full partner in the original, ad-hoc Rapid Response Workgroup. I personally participated in numerous conference calls, logistics meetings and site walk-downs from approximately September, 2009 through November, 2009, with representatives of U.S. EPA, IDNR and their contractor

4

personnel, in order to help formulate the final treatment plan strategy. Due to the MWGen Will County Station's proximity to both the electric barrier and the planned rotenone treatment zone, Midwest Generation's participation and cooperation were vital in helping IDNR implement their rotenone application and fish recovery effort. Midwest Generation provided on-site access and 24/7 support for the team assigned to one of the five rotenone injection points along the CSSC. At the request of the supervising authorities, Will County Station also altered normal plant operations during the rotenone application period to help facilitate the effective application and dispersal of rotenone in the waterway. In turn, IDNR and its contractors helped to ensure that the resultant fish kill had no adverse impact on generating station operations.

More recently, Midwest Generation has been working cooperatively with the USACE concerning its plans for the installation of a hybrid bio-acoustic barrier in the vicinity of the Midwest Generation Joliet 29 Station at the downstream side of Brandon Road Lock and Dam. As further discussed below, this work is part of the on-going effort by the USACE to implement additional methods to help deter the migration of Asian carp to the Great Lakes.²

Primarily through its long-term (over 25 years) fisheries monitoring program on the waterway, as well as individual MWGen station inspections, Midwest Generation continues to provide state and federal resource agencies with more detailed information regarding the presence of aquatic nuisance species than they would otherwise be able to obtain, due to personnel and budgetary constraints.

5

² Interim Report IIIA—full title: Dispersal Barrier Efficacy Study INTERIM IIIA – Fish Dispersal Deterrents, Illinois & Chicago Area Waterways Risk Reduction Study and Integrated Environmental Assessment: <u>http://www.lrc.usace.army.mil/pao/02June2010_InterimIIIA.pdf</u> (last accessed, October 7, 2010).

III. The Aquatic Nuisance Species Barrier Project – Its Purpose and Effects

A. Background - The Invasive Species Threat to the Great Lakes

"Asian carp" is the term used for a group of invasive species of fish that can grow up to four feet long, weigh over 100 pounds and leap out of the water. A photo of an Asian carp is attached as Attachment 1 along with a copy of a Fact Sheet on Asian carp. These fish, which are native to the large rivers of eastern China, were inadvertently introduced into the wild in the U.S. in the early 1980's from aquaculture facilities. They are capable of causing significant damage to the native food chain, as well as the recreational sport fish industry in the Midwest.

Of particular concern to the Midwest region are two species, the bighead carp (Hypophthalmichthys nobilis) and the silver carp (Hypophthalmichthys molitrix), both of which are plankton feeders. (*See* Attachments 1 & 2) As such, they are in direct competition for food with native paddlefish, bigmouth buffalo and gizzard shad, as well as with all species of juvenile fish and mussels. Because of their plankton feeding habits, they are not subject to fishing pressure by anglers and due to their size, they have no natural predators (except when they are very young). If these species are allowed to enter the Great Lakes, scientists are concerned they will devastate the Great Lakes commercial and sport fishing industries, as well as the delicate ecological balance of this unparalleled natural resource.

In July, 2002, the threat of invasion of Lake Michigan by Asian carp officially became an international issue. The International Joint Commission (IJC) for the Great Lakes sent letters to both Colin Powell (U.S. Secretary of State) and Bill Graham (Canadian Minister of Foreign Affairs) requesting "immediate action by the governments to prevent the imminent introduction of Asian carp into the Great Lakes." The IJC letter stated that: "Scientific consensus indicates that the introduction of Asian carp may result in economic and ecological damages to the Great

Lakes ecosystem that far exceed those brought about by the previous introduction of the sea lamprey and the zebra mussel." (*See* Attachment 3, IJC Letter dated July 5, 2002)

B. The Aquatic Nuisance Species Dispersal Barrier Panel

As I have previously stated, the Barrier Advisory Panel was initially created by the USACE to provide guidance and direction for the construction, operation and maintenance of Barrier I. The Panel's work has expanded to include monitoring the construction and activation of the second, more powerful CSSC electric barrier, known as "Barrier IIA." Barrier IIA was originally designed as one part of a parallel system of two more powerful barrier arrays located directly downstream of the original Barrier I. The Barrier Advisory Panel was also directly involved in helping to obtain approval and appropriations for the construction of "Barrier IIB" (the second component of the more powerful barrier system). Barrier IIB is expected to be completed within the next few months. A list of the Barrier Advisory Panel participants is attached to this testimony as Attachment 4.

The Barrier Advisory Panel meets with the USACE, U.S. Fish and Wildlife Service (USFWS), IDNR and other regulatory and natural resources agencies on a semi-annual basis to discuss barrier issues. The primary role of the Barrier Advisory Panel has been to provide input to the USACE on barrier needs and concerns, assist in identifying acceptable barrier operational parameters, provide expertise on project planning and design, identify and utilize multiple funding sources for barrier-related needs and to advance the planning, construction and safety testing of the barriers. Additionally, the Panel reviews the results of on-going research related to invasive species monitoring and detection and explores additional physical, acoustical, and other methods to deter the movement of invasive species into or out of Lake Michigan. The USACE continues to meet regularly with the Barrier Advisory Panel to obtain its input on the design, safe

7

operation and monitoring of the barriers and to identify other potential means of stopping the spread of aquatic nuisance species through the CSSC. Panel members represent more than 50 international, federal, state, regional, municipal, industrial, academic and environmental groups or agencies. A wide array of expertise is represented by the panel, whose members include field and research biologists, academic specialists, engineers, regulators, barge operators and commercial water users.

C. 2002: The CSSC Electric Barrier I Begins Operation

The Nonindigenous Aquatic Nuisance Prevention and Control Act of 1990, as amended by the National Invasive Species Act of 1996, 16 U.S.C. §§ 4701 *et seq.*, authorized the USACE to conduct a demonstration project to identify an environmentally sound method for preventing and reducing the dispersal of nonindigenous aquatic nuisance species through the CSSC between the Mississippi and Great Lakes watersheds. The USACE, with the support of the then ad-hoc Barrier Advisory Panel, selected an electric barrier because it was a non-lethal deterrent with a proven history, which would not overtly interfere with navigation in the canal.

With the help of other state and federal agencies, the USACE initiated an electrical barrier demonstration project in the CSSC. The first barrier (called "Barrier I") was energized in April, 2002 and has been in operation since that time. As shown in Figure 1 below, it is located approximately thirty miles from Lake Michigan at River Mile 296.5 in Romeoville, IL. It is less than 1 mile upstream of Midwest Generation's Will County Generating Station.



Figure 1: Aerial view of the Chicago Sanitary and Ship Canal Aquatic Nuisance Species Dispersal Barrier ("Barrier I"), located in Romeoville, IL (Source: U. S. Army Corps of Engineers, Chicago District)

As illustrated in Figure 2 below, Barrier I uses a low-charge electrical current (a maximum of approximately one-volt per inch) to create an electric field in the water across the CSSC by pulsing low voltage DC current through steel cables secured to the bottom of the canal. Because Barrier I was intended to be a demonstration project, it was designed and built with materials that were not intended for long-term use. In 2007, Congress authorized the USACE to (i) complete a new electric barrier, called Barrier II; (ii) upgrade Barrier I to make it permanent; and (iii) to operate the barrier system at full federal funding.



Figure 2: Plan view of how barrier electrodes are placed in canal bottom. (Source: http://images.suite101static.com/792724_com_db1.jpg (last accessed, October 7, 2010)

D. 2006 – August 2009: The Construction and Operation of CSSC Electric Barrier IIA

In 2006, the USACE completed construction of the first phase of the second barrier, called "Barrier IIA," in the CSSC. It is approximately 500 feet long and is located 800 to 1300 feet downstream of Barrier I. Barrier IIA was designed to operate continuously at one-volt per inch, but is capable of operating at higher electrical voltage levels of up to four-volts per inch. Because of its design, Barrier IIA can generate a more powerful electric field, over a larger area within the CSSC, than Barrier I. After a temporary safety plan was put in place to address safety concerns expressed by commercial navigational users of the CSSC, Barrier IIA was successfully operated at one volt/inch for the first time for approximately seven weeks in September and October 2008, while Barrier I was taken down for maintenance. However, Barrier IIA's

temporary operation resulted in heightened safety concerns regarding the potential for electrical arcing between barges from the electrical field generated by Barrier IIA under certain conditions.³ This "sparking" between barges transiting the barrier creates a risk to all barge workers, especially those with flammable cargoes. Due to these safety concerns, it was decided that Barrier IIA operation should be limited to one volt/inch until such time as safety testing results determined that higher voltage operation would not pose a significant risk to human activity within the barrier zone. From April 2009 until August 2009, both Barriers I and IIA were in operation simultaneously at the one-volt per inch level

E. August – December 2009: The Discovery of Asian Carp in the CSSC, the Rotenone Fish Kill "Operation Silver Screen", and Plans for Barrier IIB

On August 11, 2009, I attended a Barrier Safety Committee meeting at which the USACE informed the primary stakeholders of its intention to increase the strength of the barrier electrical field in response to the increased threat of Asian carp moving upstream. The USCG was present and re-emphasized its continuing goal to protect the health and safety of all waterborne transit, with the highest priority being to ensure that commercial navigation would be protected to the greatest extent possible.

At an August 12, 2009 press conference, the USACE issued notice that it planned to increase the voltage of Barrier IIA to two-volts/inch on a full time basis, beginning on August 17, 2009. (A copy of the USACE August 12, 2009 Press Release is attached as Attachment 5). This action was taken based on eDNA testing results indicating that Asian carp were present above the electric barriers and much closer to the Great Lakes waterway system than previously

³ Safety concerns from electrical arcing had begun as early as 2005. During USACE safety testing of Barrier I in January 2005 at the one-volt per inch operating level, sparking was observed at points where metal-to-metal contact occurred between two barges in the barrier field. Operating Barrier IIA at higher voltages, up to four-volts per inch (the maximum capacity), presents an even higher risk of electrical arcing; however, there is no data yet to indicate the magnitude of this increased risk. (*See* Attachment 5 for USACE Safety Notice)

thought. (*See* 2009 and 2010 eDNA results summaries issued by the ACRCC in Attachment 6). The new genetic water testing results also indicated that Asian carp were closer to the electric barrier than previously thought based on standard physical sampling methods. Environmental or "eDNA" testing is a surveillance tool that tests for the genetic presence of a specific species of fish in the water. This testing protocol was developed by researchers at the University of Notre Dame. The USACE has stated that "eDNA is a strong indicator of Asian carp presence." Positive eDNA results for Asian carp were obtained from samples taken within five miles downstream⁴ of the barrier location during the July-August, 2009 timeframe.

In response to these developments, the USCG implemented a Regulated Navigation Area (RNA) which limited access to the barrier area to only those commercial vessels which meet specific criteria and follow pre-established protocols when traversing the barrier area while Barrier IIA was in operation. Terms of the RNA were discussed with and approved by important stakeholders, including Midwest Generation, prior to implementation. Since mid-August, 2009, Barrier IIA has been operating at two volts per inch. (A copy of the August 18, 2009 RNA is available at: <u>http://www.piersystem.com/go/doc/1295/312782/</u> (Issued 8/18/2009) (last accessed, October 7, 2010)

Shortly thereafter, in September, 2009, Asian carp eDNA was detected approximately only one mile downstream of the barrier, even closer than the eDNA testing performed in the preceding months. (*See* September 18, 2009 USACE Press Release in Attachment 7). This unexpected discovery spurred an even more heightened sense of urgency among all involved governmental and natural resources agencies to ensure that the existing invasive species

⁴ "Downstream" is the term used to describe the portion of the waterway that leads south toward the Mississippi River.

deterrents remain in place to protect the Great Lakes. Then, in October, 2009, Asian carp eDNA was detected in the Cal-Sag Channel and Calumet River, which is upstream of the barrier zone.

In December, 2009, an approximately 6 mile section of the CSSC was closed during scheduled maintenance of Barrier IIA. Due to concerns that Barrier I's voltage alone would not be effective in deterring juvenile Asian carp, and the recent eDNA testing results indicating the presence of Asian carp in the immediate vicinity of the barriers, a fish toxin known as rotenone was applied to the canal between Barrier I and the Lockport Lock and Dam as part of "Operation Silver Screen.". At least 450 people from 20 agencies from the Great Lakes states and Canada assisted in this effort, along with all of the primary industries on the canal system, including Midwest Generation. A total of approximately 500,000 pounds of fish were collected during Operation Silver Screen. One bighead Asian carp was collected, although it is suspected that more dead Asian carp were present on the canal bottom but could not be retrieved.

F. 2010: Construction of the CSSC Electric Barrier IIB

Construction on a third electric barrier ("Barrier IIB") is underway at this time. Barrier IIB will augment the capabilities of Barriers I and IIA. The location of Barrier IIB is in the CSSC, approximately 220 feet upstream of Barrier IIA, as shown in Figure 3 below. The intention is for all three electric barriers (Barriers I, IIA and IIB) to work together to deter the migration of invasive species through the canal system (although it is currently more effective in preventing upstream migration than downstream).⁵ The estimated total project cost through

⁵ While there is an electric current generated both upstream and downstream of the barrier, there are two reasons why the barrier system is less effective in preventing invasive species from moving in the downstream direction:

⁽¹⁾ The way the electric field is configured provides a stronger current on the downstream side, thereby increasing the repelling effect towards those species on their way upstream; and

⁽²⁾ Any high flow situation in the canal system (which happens frequently during wet weather events) would serve to "push" invasives through the barrier, whether they like it or not. Since the barriers are not designed to kill, they would then resume their downstream journey, undeterred.

completion of Barrier IIB and upgrade of Barrier I to make it a permanent fixture in the CSSC is \$29.6 million. A map showing the location of Barriers I, IIA and IIB is included in Figure 3 below. Additional background information on the electrical barrier project may be obtained at: http://uscg.fishbarrierinfo.com/go/doctype/1295/16324 (last accessed, October 7, 2010).

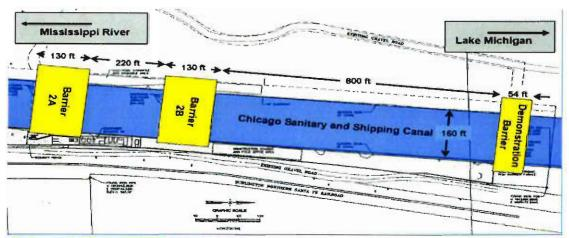


Figure 3: Illustration of the Chicago Sanitary and Ship Canal Aquatic Nuisance Species Dispersal Barriers in Romeoville, IL.

G. Other Changes in the CSSC Arising from the Electric Barrier Project

In addition to the installation of the electric barriers themselves, other changes have occurred in the CSSC as a result of the operation of the barriers. The USACE has also installed blasting mats at the bottom of the CSSC to draw down the effects of the extended electrical field generated by the barrier. This measure was shown to be relatively effective based on subsequent USACE-conducted safety tests.

In 2010, the USACE proposed the installation of additional parasitic structures in the canal bottom to help further draw down the stray current being emitted by the barrier arrays outside of the barrier zone (*See* copy of July 19, 2010 IDNR Public Notice in Attachment 8).

This is being done in advance of the start-up of Barrier IIB (expected in mid-to-late October, 2010).

There also have been changes made that affect navigation (both recreational and commercial) in the electric barrier areas, as well as in other areas affected or potentially to be affected by governmental efforts to prevent the migration of Asian carp. Based on its outreach efforts to primary stakeholders, the USCG and the USACE developed regulations and safety guidelines, with input from stakeholders (including Midwest Generation), to address the risks and hazards associated with operating the electric barriers. The USCG has issued a series of Temporary Interim and Final Rules to help ensure the continued safety of persons and/or equipment in the vicinity of the electric barriers. These regulations have been published in the Federal Register in a series of final and temporary final rules. See, e.g., 33 CFR 165.923, 70 Fed. Reg. 76692 (December 28. 2005); 71 Fed. Reg. 4488 (January 27, 2006); 71 Fed. Reg. 19648 (April 17, 2006); 73 Fed. Reg. 33337 (June 12, 2008); 73 Fed. Reg. 37810 (July 2, 2008); 73 Fed. Reg. 45875 (August 7, 2008); 73 Fed. Reg. 63633 (October 27, 2008); 74 Fed. Reg. 6352 (February 9, 2009); 74 Fed. Reg. 24722 (May 26, 2009); 75 Fed. Reg. 759 (January 6, 2010); and 75 Fed. Reg. 36288 (June 25, 2010). These rules, in relevant part, include the establishment of a Regulated Navigation Area on the CSSC near Romeoville, Illinois and a "Super" Safety Zone covering 77 navigational miles from the Brandon Road Lock and Dam to Lake Michigan (including the Des Plaines River, CSSC, Chicago River and Cal-Sag Channel).

The RNA encompasses an area approximately 2.5 miles long (located between mile markers 295 and 297.5 in the CSSC, approximately 1.1 miles south of the Romeo Road Bridge to approximately 1.3 miles northeast of the Romeo Road Bridge). *See* <u>http://www.piersystem.com/go/doc/1295/431975/</u> (last accessed, October 7, 2010). Transit

15

through the RNA requires compliance with various measures, including the prohibition of any commercial vessel meeting, passing or overtaking another; tow boat assistance for barge tows containing one or more red flag barges; and a complete barring of all vessels of less than 20 feet from entering or traversing the RNA. In certain parts of the RNA, additional restrictions apply. The boundaries of the RNA are marked by the following permanent signage posted at both ends, along with other visible warning indicators to alert canal users of the inherent dangers within the electric barrier zone:



The safety rules place navigational, environmental and operational restrictions in the prescribed area(s) to protect vessels and persons from the hazards associated with any federal and state efforts to control aquatic nuisance species.⁶ The safety rules have been carefully crafted in order to minimize the potential for adverse significant regional economic impacts, given that statistics show that 17.7 million tons of cargo pass through the waterway annually, the

⁶ Because the protection of Midwest Generation's electric generating operations is one of the USACE's primary concerns, Midwest Generation has participated with the USACE in identifying additional measures to protect commercial navigation against safety hazards caused by the electric barriers' operations. A coal transfer facility at MWGen's Will County Station, where barges are loaded and sent upstream to Crawford and Fisk Stations, is located less than one mile downstream of the clectric barrier zone. These barges were part of the USACE barge safety tests at the higher electric barrier voltage operation conducted from August 17-19, 2009 within the barrier zone. Midwest Generation worked with the USACE to conduct this barge configuration testing in an attempt to minimize the potential for electric arcing to occur. Based on this testing, recommended practices were implemented by coal barge operators to ensure the continued safety of barge crews, equipment and cargo.

equivalent of 162,000 rail cars or 708,000 semi trucks. (*See* "Coast Guard Discusses its Role in U.S. Army Corps of Engineers Aquatic Nuisance Species Dispersal Barrier Project," Coast Guard's Ninth District Public Affairs Website at:

http://www.d9publicaffairs.com/go/doc/443/246215/ (last accessed, October 4, 2010)

Most recently, the USCG implemented what it refers to as a "Super Safety Zone" that creates a temporary safety zone, which may be enforced in segments, in a 77-mile area from Brandon Road Lock and Dam to Lake Michigan. This temporary interim rule is intended to restrict vessels from entering certain segments of the navigable waters of the Des Plaines River, the CSSC, branches of the Chicago River, and the Calumet-Saganashkee Channel (Cal-Sag Channel) during the implementation of Asian carp control efforts. (*See* 75 FR 26094 (May 11, 2010))

IV. MIDWEST GENERATION'S ROLE IN THE ELECTRIC BARRIER PROJECT AND DISCOVERY OF ASIAN CARP IN UPPER DRESDEN ISLAND POOL ("UDIP")

Midwest Generation has five electric generating stations (Fisk, Crawford, Will County Joliet 9 and Joliet 29) located on the CSSC and lower Des Plaines River, the hydraulic link between Lake Michigan and the Mississippi River watershed. As such, these stations are strategically located for purposes of monitoring the progression of aquatic nuisance species both upstream towards the Great Lakes and downstream towards the Mississippi River basin. The Midwest Generation Will County Station is less than one River Mile downstream of Barrier I. (*See* Attachment 9). At the IDNR's request, Will County Station personnel continuously monitor for signs of Asian carp. Midwest Generation continues to sponsor seasonal fisheries monitoring of the lower Des Plaines River from just downstream of Barriers I and IIA in the CSSC down to the confluence with the Kankakee River. Midwest Generation's sampling crew conducts twice monthly monitoring at 21 locations in the waterway annually from May through

September. Any sightings of Asian carp (or other known invasive species) are immediately reported to both IDNR and the USFWS. These organizations rely on Midwest Generation's sampling program to augment their own monitoring programs that are done on a less frequent basis due to resource constraints.

In early 2002, as part of its long-term fish monitoring program in the Lower Des Plaines River, Midwest Generation contractors collected a five-pound Asian carp upstream of Dresden Lock and Dam – the furthest upstream point that the species had been found at that time. Midwest Generation's 2002 Asian carp finding was a trigger for expedited work by regulatory and natural resource management agencies to improve the invasive species electric barrier. Midwest Generation station personnel also currently monitor for the presence of the round goby, another exotic nuisance species, at the request of the IDNR and the USFWS.

In May 2003, Midwest Generation was invited to participate in the Aquatic Invasive Species Summit, co-sponsored by the City of Chicago and USFWS. Representatives of Midwest Generation were asked to attend due to our familiarity with both the configuration and biology of the waterway, as well as the placement of our generating stations along the canal/river system. The 2003 Aquatic Invasive Species Summit identified various Asian carp control strategies for further consideration; many of these strategies have been included in the 2010 Asian Carp Control Strategy Framework. The executive summary of the 2003 Aquatic Invasive Species Summit findings is found at the following link:

http://egov.cityofchicago.org/webportal/COCWebPortal/COC_ATTACH/Aquatic_Invasive_Species_Summary.pdf (last accessed, October 7, 2010).

In May, 2010, Midwest Generation's fisheries monitoring consultants, EA Engineering, Science and Technology, captured six bighead Asian carp, including a female in full breeding condition, in the Lower Des Plaines River, just upstream of the I-55 Bridge, in the area known as

the UDIP in this proceeding. The captured Asian carp ranged in size from 27" to 42" in length and 15 to 32 pounds in weight. This development, the largest single Asian carp collection in any of the prior MWGen fisheries monitoring events, was immediately shared with IDNR personnel. Midwest Generation also made the EA field crew available to the Asian Carp Response Team authorities to provide further assistance and information regarding this discovery. Further details of the capture of these adult bighead carp and the implications for the UDIP are discussed in the pre-filed testimony of Greg Seegert of EA Engineering, Science and Technology regarding Asian carp issues. (See Testimony of Greg Seegert, R08-9, Subdocket C, filed October 8, 2010). Since May 2010, IDNR and USFWS have significantly increased their efforts to capture Asian carp in the CAWS and downstream of the CAWS to attempt to confirm the positive eDNA findings and to determine the standing population of Asian carp in the waterway. (See http://www.piersystem.com/go/doc/1295/539735/ (last accessed, October 7, 2010) Midwest Generation also continues to assist IDNR with its plans to deter invasive species, as well as develop emergency measures to deal with these species, should they breach the in-place defenses currently in place.

In 2010, Midwest Generation began working with the USACE regarding its investigation for the proposed installation and operation of a bio-acoustic bubble barrier (or "ABS system," as it is called) in the UDIP. The USACE was performing this work pursuant to the Water Resources Development Act 2007, which directed it to perform a study of a range of options or technologies for reducing impacts of hazards that may reduce the efficacy of the electrical barriers.⁷ In an April 2010 report, entitled "Interim IIIA, Fish Deterrent Barriers, Illinois and

⁷ To expedite the efficacy evaluation, USACE divided the study into several phases. These phases are outlined in the ACRCC Framework (May, 2010):

http://www.asiancarp.org/Documents/AsianCarpControlStrategyFrameworkMay2010.pdf (last accessed October 7, 2010).

Chicago Area Waterways Risk Reduction Study and Integrated Environmental Assessment" (dated April 2010), the USACE and its partner agencies in the ACRCC considered how technologies such as air bubble curtains, lights and sounds can be used to deter Asian carp movement. (Full report available at:

http://www.lrc.usace.army.mil/pao/02June2010_InterimIIIA.pdf (last accessed, October 7, 2010)

Air bubble curtains consist of pumped compressed air through a diffuser to create a continuous dense curtain of bubbles, which can cause an avoidance response in fish. Sounds are currently used in one of two ways to deter fish: underwater loudspeakers or sound projectors to produce a diffuse omni-directional field of sound that can block fish movement or coupling sound sources to a bubble curtain to produce a discrete "wall of sound" (known as an "evanescent" or rapidly decaying field). Similarly, lights can be used in combination with bubble curtains to enhance the effectiveness of both and strobe lights can repel fish by eliciting an avoidance response. As discussed in the Interim IIIA report, combining an acoustic deterrent with an air bubble curtain and strobe lights was judged to be the best available Interim Risk Reduction Measure (IRRM) that has the potential to reduce the risk related to Asian carp nigration in the CAWS when fully functional. (*See* Interim IIIA Report, p. 32 *et seq.*)

The USACE is working with the IDNR and the USFWS to identify data needed to effectively operate this system and measure its efficacy, as well as to assess the possibilities of using the ABS fish deterrent measure in conjunction with other technologies such as the use of attractants (*i.e.* pheromones, plankton, lights, etc.) that could help guide fish into certain control zones. As part of the deterrent site screening process, locations were assessed both above and below the electric barrier zone. Downstream sites were generally favored, as they would be able to prevent upward movement of Asian carp before they are able to reach the electric barrier zone.

Other criteria were included in the process to identify potential locations for fish deterrents. These criteria included physical site characteristics, real estate requirements, construction access, availability of utilities, the presence of an upstream pool or adjacent diversion area for fish, as well as proximity to outlets into Lake Michigan. The USACE utilized aerial mapping to locate potential sites, and then followed up with site visits to further evaluate the acceptability of the sites. Eight locations were chosen as good candidate sites for placement of the recommended ABS fish deterrent measure. Three of these sites were downstream of the Electrical Dispersal Barrier and five were upstream of the current barrier in the CAWS and closer to Lake Michigan.

Among the eight potential candidate sites for placement of the acoustical barrier, the USACE considered Dresden Island Lock and Dam, the Des Plaines River at Brandon Road Lock and Dam, and the CSSC at Lockport Lock and Dam sites as potential demonstration/downstream sites. However, because Asian carp have been observed and tagged in the Dresden Island Pool, the Dresden Island Lock and Dam was quickly eliminated as an appropriate site. The two remaining sites, the Brandon Road Lock and Dam and the Lockport Lock and Dam sites both include a number of features that appear to be conducive for a demonstration project location. While both sites have a large pool on the downstream side of the Lock and Dam, there are a number of physical bypass opportunities at the Lockport Lock and Dam that might allow the Asian carp to bypass a bio-acoustical barrier. These bypasses include parallel streams or canals that allow passage past the lock and dam to upstream locations. Because of the existence of these bypasses, the Lockport Lock and Dam site was eliminated from further consideration as an appropriate site for the demonstration project.

The Brandon Road Lock and Dam facility is located at the northern (*i.e.* upstream) end of the Dresden Island pool upstream of locations where Asian carp have been recovered. While one

21

bighead carp was recovered during rotenone application in the Lockport Pool in December 2009, additional individuals of the target species have not been recovered in the Lockport Pool. The presence of the target species is needed to calibrate elements of the demonstration ABS fish deterrent to the target species. Fisheries biologists can tag and release Asian carp downstream of the demonstration ABS fish deterrent and the electric dispersal barrier, and then track their movements to determine the effectiveness of the ABS and to adjust its operation, as necessary, to obtain the maximum deterrent possible. The pool on the downstream side of the Brandon Road Dam provides a suitable location for Asian carp that are deterred by the ABS barrier to congregate and be effectively collected by fisheries biologists by various means, including broad-scale rotenoning and/or intensive commercial netting. Further, because the electric barrier is located upstream of the Brandon Road Lock and Dam, that barrier can provide redundancy to the ABS barrier while its operation is being optimized.

In summary, based on an extensive review of the eight potential installation sites, the USACE ultimately determined and recommended to the Aquatic Nuisance Species Barrier Panel that the most suitable location for the installation of a "hybrid ABS fish deterrent system" (*i.e.*, an acoustic bubble curtain with strobe lights) is at the Des Plaines River near the Brandon Road Lock and Dam, which is part of the UDIP – the term used in this rule-making. (*See* June 15, 2010 Minutes of the Aquatic Nuisance Species Barrier Panel Meeting, 2nd page, a copy of which is attached as Attachment 10).

The proposed Brandon Road ABS barrier deterrent system site consists of a cross section in the Des Plaines River at the downstream entrance to the Brandon Road Lock (Attachment 11). The ABS barrier system would be placed between riprap revetments on each wall of the lock entrance channel. Its placement, combined with intensive sampling efforts led by IDNR, would

direct dispersing fish to the dam spillway area to the northeast where Hickory Creek flows into the Des Plaines River, where they will be effectively removed from the system by various means, including the application of rotenone and/or other physical removal methods. The feature width would be approximately 400 feet, spanning the entire navigational channel and shoreline area immediately downstream of the approach to the Brandon Road Lock and Dam.

The real estate needed to be acquired for the Brandon Road ABS barrier system installation is currently owned by Midwest Generation. The controlling structure for this barrier would be placed on Midwest Generation Joliet Station #29 property, just east of the plant. The USACE first approached Midwest Generation about this project in April, 2010. Since that time, both real estate right-of-access and environmental background work has been done to support this effort.

As explained by Col. Quarles of the USACE during the June 15, 2010 meeting of the Aquatic Nuisance Species Barrier Panel meeting that I attended, this combination of acoustic, bubble and strobe light deterrents located at a strategic point in the waterway system is intended to guide Asian carp into a geographically isolated location (*i.e.*, the Brandon Road tailwater) in order to allow partner agencies to conduct control and eradication efforts in that smaller and contained area. According to Col. Quarles, the Brandon Tailwater area would serve as the best possible location to stage a controlled "killing ground" for Asian carp herded in by the ABS barrier system. (It is also important to note that this strategy is not species-specific and will impact any fish which find themselves in this area when intensive Asian carp removal efforts are underway). The entire Brandon Tailwater area would be able to be isolated from the rest of the Lower Des Plaines River in this location. Due to its shallowness, as well as the means to control the flow (being that it is directly downstream from the Corps' lock and dam tainter gate system),

this location would afford both cost effective and comprehensive application of piscicides (*e.g.*, rotenone) to kill the fish herded into this area by the ABS barrier, and would also allow for the efficient and effective collection of these fish by IDNR and other natural resources agencies The ABS barrier system will allow the USACE to calibrate the components system to the most effective settings for Asian carp because it will be located in an area where Asian carp are known to exist and where it has the potential to reduce the population of Asian carp challenging the electric dispersal barrier. The system will be used in conjunction with other control measures such as intensified monitoring, commercial fishing and implementation of more extensive monitoring and rapid response programs. It is believed that this adaptive management strategy offers the best means currently available to rapidly and substantially reduce the risk of Asian carp establishing a self-sustaining population in the Great Lakes via the Illinois Waterway System.

V. CONCLUSION

While there are many competing scientific views on how best to prevent the spread of aquatic nuisance species, both the USACE, USCG and IDNR have accepted the need to sacrifice the full use of the CAWS, as well as the UDIP, in order to better protect the Great Lakes and Mississippi River ecosystems. They also have recently reiterated their commitment to ensure the protection of commercial navigation, even at the expense of secondary contact recreational uses in the CAWs. The series of electric barriers, especially at higher operating voltages, are in effect eliminating the zone of passage through the CSSC for all independently motile (free-swimming) forms of aquatic life. It is also inadvertently presenting threats to the safety of those who traverse the area, either by water or by land, such that even secondary recreational use in the CSSC Safety Zone has been totally prohibited. Clearly, the electric barriers' operation will

24

continue to be an inherent part of the CSSC well into the future, or at least until such time as a more permanent, impenetrable solution is found to stop invasive species transfer between the Great Lakes and Mississippi River Basin. As such, any attempt to upgrade the existing uses of the canal system to enhance the ability of aquatic life to use the CSSC as a "highway" between areas of better habitat appear to be in direct conflict with recent federal government decisions and directives that are aimed at preventing aquatic migration through the CSSC and limiting recreational use due to the tisks presented.

Similarly, there are also significant changes planned for the UDIP based on the progress to date on the proposed installation of an ABS deterrent system that will also change the current aquatic community in the UDIP. The Brandon Road tailwater would be isolated from the rest of the Lower Des Plaines River as it becomes a dedicated location for Asian carp control measures, including intensive sampling measures and ultimate eradication through chemical or physical means, actions which will impact both Asian carp and native fish. These control strategies need to be considered in assessing the ability of the UDIP to attain the Clean Water Act goals for aquatic life. When taken together with the other evidence that has been introduced in this proceeding regarding the lack of good habitat, contaminated sediments, flow issues, CSOs, and other urban impacts, they clearly support a determination that the UDIP is not capable of attaining these goals at this time.


Respectfully submitted

ATTACHMENTS

Pre-Filed Testimony of Julia Wozniak Regarding Asian Carp Issues

Attachment 1	Asian Carp Photos and Fact Sheet
Attachment 2	Information from USFWS on Asian Carp Identification
Attachment 3	International Joint Commission (IJC) Letter dated July 5, 2002
Attachment 4	Chicago Sanitary and Ship Canal Aquatic Nuisance Species Dispersal Barrier Advisory Panel
Attachment 5	USACE Press Release dated August 12, 2009
Attachment 6	2009 and 2010 eDNA Testing Results
Attachment 7	USACE Press Release dated September 18, 2009
Attachment 8	USACE Parasitic Structures Information
Attachment 9	Location of Barrier Zone in Relation to Midwest Generation's Will County Station
Attachment 10	ANS Barrier Advisory Panel Meeting Minutes from June 15, 2010
Attachment 11	ABS Barrier Plan for Brandon Road Lock and Dam

Attachment 1 Asian Carp Photos and Fact Sheet





sites, likely the result of escapement from aquaculture facilities. The silver carp's history and use in Arkanass are closely intertwined with that of the bighead carp; and due to its feeding habits, the silver earp is also a direct competitor with all native fish larvae and juveniles; with adult paddlefish, bigmouth buffalo and gizzard shad; and with native mussels. The silver carp is presently spreading rapidly throughout the large rivers of the Mississippi River Basin, with huge numbers and significant natural reproduction being documented by biologists in off-channel and backwater habitats.

Black carp (*Mylopharyngodon piceus*): The black carp is native to most Pacific drainages of eastern Asia. It was first brought to the U.S. in the early 1970's as a "contaminant" in imported grass carp stocks delivered to a fish farm in Arkansas. The species closely resembles the grass carp in appearance, except that the gill rakers are fused and hardened (looking almost like human molars) for use in erushing the shells of mollusks and erustaceans, the black carp's primary food. A second importation occurred in the early 1980's, this time

for use as a food fish and as a biological control agent to combat the spread of a trematode parasite in cultured caffish. The first and only known record of escapement or release to the wild occurred in Missouri in 1994 when thirty or more black carp,



Black curp (Myleptkarymgodon piccus)

along with several thousand bighead carp escaped into the Osage River in Missouri when high water flooded holding ponds at a private aquaculture facility near Lake of the Ozarks. Black carp are eurrently proposed for widespread use by fish farmers for the control of snails, the intermediate host of the trematode parasite in catfish. Many Mississippi River Basin states have requested through the Mississippi Interstate Coopera-

tive Resource Association (MICRA), that the U.S. Fish and Wildlife Service regulate the usc of black carp by placing it on the federal list of injurious wildlife species under the Lacey Act. Most states feel that black carp pose a serious threat to native mollusk and snail species, many of which are federally listed as threatened or endangered. Meanwhile, Mississippi, Arkansas, Texas and Missouri permit stocking of genetically altered and presumably sterile black carp in fish farm ponds. Missouri has also initiated a 5-year program to supply limited numbers of genetically altered black carp to fish farmers in the hope that state officials will be more successful than private operators in preventing the escape and spread of this non-native species.

the threat of non-native species in your area, and to the spread of non-native species nationwide. Consult your species. Utilize care in the purchase and use of baitfish baitfish to the wild; always destroy them or return them them for your home aquarium. Never release pet fish or in lakes and streams. Ask your bait dealers where their purchased for proper disposal. Support stronger local, your concerns for the protection of native species and and needs of aquarium fish species before purchasing What Can You Do? Become more informed about the local, state, and federal conservation authorities as to to your bait dealer. Learn and understand the biology natural resource agencies in all of their efforts to stop state and federal regulations designed to prevent the spread of non-native species, and let others know of aquatic organisms from the home aquarium to open biodiversity. Support your local, state and federal culture, maintenance, and stocking of non-native baitfish came from, and never release any unused waters. Either destroy them, sell or give them to laws and regulations governing the importation, someone else, or return them to the store where he spread of non-native species of any kind!

For more information contact:

U.S. Fish and Wildlife Service La Crosse Fishery Resource Office 555 Lester Avenue Onalaska, Wisconsin 54650 (608) 783-8434



U.S. Fish & Wildlife Service

Asian Carp



Bighead carp (50 lbs) caught in the Cumberland River, Tennessee in May 2000.

Four species of large Asian carps (grass, bighead, silver fish and shellfish when released or escaped to the wild. In fact, in the fall of 1999, fish kills in isolated ditches the 1800's as a food fish, has become so widespread in included large numbers (97%) of Asian carps, but only that incident, reports came in of commercial fishermen and black) have been imported into the U.S. for use in abundant, wreaking widespread havoc with native fish having to abandon fishing sites on the Missouri River common carp, introduced by European immigrants in the U.S. that in most areas it is considered part of the one individual each of four native fish species. After adjacent to the Upper Mississippi River on the Mark because they were catching so many Asian carps that Twain National Wildlife Refuge in southern Illinois more and more concerns about their effect on native the aquaculture industry, and biologists are raising native fauna. The fear is that in time the other four Asian carps will become as widely distributed and they found it impossible to raise their nets. The and shellfish habitats and foods.

Electronic Filing - Received, Clerk's Office, October 8, 2010

known to consume many pounds of aquatic vegetation imported into the U.S. in 1963 to aquaculture facilities species typically inhabits large rivers but can be raised Farming Experiment Station in Stuttgart. By the mid-Grass carp (Ctenopharyngodon idella): The grass carp or white amur, native to eastern Asia, was first research in the control of aquatic vegetation. This in a single day. The first release into open waters in ponds and rice fields; and large individuals are occurred as a result of escapement from the Fish in Auburn, Alabama and Stuttgart, Arkansas for 1960's the Arkansas

stocked the species have rapidly spread that time grass carp raising the species state lakes. Since Commission was Roanoke; and by in more than 100 1978 Arkansas biologists had Game and Fish accidental and at a state fish through the hatchery in to 45 states



Greese curp (Chewopharyngashan Idelle) Pratingen with indradarithma

palatable of all of the Asian carps. While introduced to The species has limited potential as a gamefish, and as acceptance of grass earp is reported to be very high in gray minnow has established itself and is reproducing consume troublesome aquatic plants, grass carp have in the wild. Grass carp began to appear in the catches intentional, legal and illegal release by numerous state of Arkansas' commercial fishermen in the early 1970's, Despite efforts to control the spread of grass carp by a food fish the flesh is often said to be tainted with a been known to clean entire lakes of all aquatic plants, (50+ 1bs), elongate, stout-bodied, blunt-headed, pale and federal agencies, private groups and individuals. stocking individuals thought to be sterile, this large and by 1976, 25 tons were reported taken statewide. strong algal flavor. However, local demand for and some markets. Grass carp are regarded as the most and to then consume organic detritus and animal

macrophyte, phytoplankton, and invertebrate communiof lakes; disruption of food webs and trophic structure; ties; interference with the reproduction of other fishes; materials. Negative impacts on native organisms have preferred fish habitats; enrichment and eutrophieation been summarized to include: interspecific competition and introduction of nonnative parasites and diseases. decreases in refugia for other fishes; modification of for food with invertebrates (i.e., crayfish) and other fishes; significant changes in the composition of

carp, native to the large rivers of eastern China such as private fish farmer in Arkansas who wanted to use them Bighead carp (Hypophthalmichthys nobilis): Bighead the Yangtze, were first brought to the U.S. in 1972 by a evaluated by the Arkansas Game and Fish Commission appear in open public waters (i.e. the Ohio and Missisto improve water quality and increase fish production benefits and impacts. Bighead carp first began to and Auburn University for its potential biological in culture ponds. By 1974 the species was being sippi rivers) in the

many Midwestern early 1980's, likely along the borders rivers, and filling escapement from species has now below dams on been recorded from within, or fish farms and facilities. The reported to be arge numbers states, and is "piling up" in of, at least 18 aquaculture the result of the nets of





nichthry nobility Undergon with Auroshuchen Bighent carry (Hypoplathata)

head. Scales are very tiny, resembling those of trout, bighead carp is a very large deep-bodied, somewhat commercial fishermen to the point that nets can't be lifted and fishing sites have to be abandoned. The aterally compressed (narrow) fish with a very large

and aquatic insect larvae and adults. Because of it's fishes and native mussels. Some cultures value the particularly in cities with large ethnic Asian commuand prefer that these fish be kept alive until immedi-(surface) zones of large lowland rivers, consuming gizzard shad; as well as with all larval and juvenile ately before cooking. Such demands are growing, allowing the species to strain plankton organisms from the water for food. The bighead carp utilizes and the eyes are situated below the midline of the with the native paddlefish, bigmouth buffalo, and body. Gill rakers arc long, comblike and close-set flesh of bighead carp as a source of food protein large quantities of bluegreen algae, zooplankton, feeding habits, the species is a direct competitor open water areas, moving about in the euphotic nities.

silver carp, native to eastern Asia and the Amur and other lowland rivers of China, was also first brought Silver carp (Hypoplathalmichthys molitrix): The apparently for use in phytoplankton control in to the U.S. by an Arkansas fish farmer in 1973, ponds and as a


food fish. By the mid 1970's, it was by the late 1970's sewage lagoons. six state, federal, bodied, laterally large minnow is being raised at Arkansas; and (narrow), very compressed stocked in 4 and private facilities in it had been This deepmunicipal



similar to the bighead carp, but much morc efficient

Silver curp (Hypopplehalonichthys molitric)

Attachment 2 Information from USFWS on Asian Carp Identification



Attachment 3 IJC Letter dated July 5, 2002



International Joint Commission

July 5, 2002

Honorable Colin Powell Secretary of State 2201 C Street, NW Washington, DC 20520 The Honourable Bill Graham Minister of Foreign Affairs 125 Sussex Drive Ottawa, Ontario K1A 0G2

Dear Secretary Powell and Minister Graham

The purpose of this letter is to request immediate action by the governments to prevent the imminent introduction of Asian carp into the Great Lakes. Scientific consensus indicates that the introduction of Asian carp may result in economic and ecological damages to the Great Lakes ecosystem that far exceed those brought about by the previous introduction of the sea lamprey and the zebra mussel.

Recent evidence indicates Asian carp, prolific non-indigenous aquatic nuisance species, may now bc within 25 miles of Lake Michigan – putting the entire Great Lakes Basin ecosystem at highest risk of invasion. Three species of Asian carp (silver, bighead, and black) were purposefully introduced to the southern USA to control problematic algal blooms and populations of snails that affected the fish aquaculture industry. The bighead and silver carp species escaped from confinement during major flood events in the early 1990's, and entered the Mississippi River. Since this time, they have moved up through the Mississippi River system, and now occur in the Illinois River and are approaching the Chicago Ship and Sanitary Canal, which is connected, to the Great Lakes near Chicago, Illinois. It is believed that, based upon their current rate of dispersal, Asian carp could reach Lake Michigan from the Mississippi –Illinois system within this year. In addition, one Bighead carp was collected in a net in Lake Erie in 2000 by scientists at the University of Guelph and another was found in a fountain in downtown Toronto, most likely the result of intentional releases.

The International Joint Commission brings this urgent matter to your attention under its alerting capacity pursuant to the Boundary Waters Treaty of 1909 and its responsibilities under the Great Lakes Water Quality Agreement. The Commission believes that Asian carp pose a tremendous threat to the biological integrity of the Great Lakes. Evidence to date indicates that these species can grow to an immense size (over 50 inches and 50 - 110 lbs.) and can consume large quantities of food (up to 40% of their body weight daily in vegetation, zooplankton, or native mussels and fish). Silver carp have been known to reach weights of 12 lbs. in one year of life, quickly becoming so large as to no longer be vulnerable to native predators. Asian carp are extremely prolific (each female carries up to 1 million eggs), quickly becoming common in invaded habitats. Commercial fisheries within some reaches of the Mississippi River have ceased as a result of impacts from these creatures, leaving native fish populations decimated and native

Washington • Ottawa • Windsor 1250 23rd Street NW, Suite 100, Washington, D.C. 20440 (202) 736-9000 mussel populations at risk. In some backwaters of the Mississippi River system, surveys during seasonal fish kills have documented populations of 97% Asian carp and only one of each of 4 native species.

The National Invasive Species Act of 1996 directed the U.S. Army Corps of Engineers to investigate and identify environmentally sound methods for preventing and reducing the dispersal of non-indigenous aquatic invasive species between the Great Lakes-St. Lawrence River and the Mississippi River drainage basins through the Chicago Ship and Sanitary Canal (the Canal). The Canal forms a man-made link between the Great Lakes and the Mississippi River system, providing a ready conduit for transfers of non-indigenous aquatic invasive species between the two systems.

The Corps of Engineers, working in cooperation with the Environmental Protection Agency, initially began design and construction of an electronic dispersal barrier to determine if the movement of invasive species from the Great Lakes basin into the Mississippi River system could be halted. The round goby (another well known non-indigenous aquatic invasive species) was the initial focus of this effort. Although this project was not completed in time to prevent the movement of the round goby into the Mississippi River, this \$2.2 million barrier system may be effective in preventing the movement of Asian earp into the Great Lakes. The electrical barrier was turned on in April 2002. However, as currently authorized, this barrier is only a limited life, experimental prototype and is scheduled to be removed at the end of the 18-month Corps investigation. It will require more extensive testing and modification to ensure that it effectively prevents movement of Asian carp into the Great Lakes. The current prototype design and funding level does not provide for a backup electrical generator, so that in the absence of electrical power, the barrier will fail (the Chicago area experiences frequent electrical supply interruptions).

In addition, a second, permanent barrier should be installed to increase the probability of stopping the movement of Asian carp into the Great Lakes. Also, it may be necessary to evaluate long-term options with broader applications, other chemical and physical measures, to prevent this waterway from becoming a "revolving door" for aquatic invasive species between the Mississippi River-Great Lakes-St. Lawrence River systems. Research on such issues will require funding.

The Commission believes that it is vital that the governments take action immediately to stop these fish from entering and establishing themselves in the Great Lakes.

The U.S. government needs to:

- Appropriate funds for FY 2003 to support operation of the current temporary barrier system and acquisition of a back-up generation system for this barrier in order to ensure its continuous operation. There are no funds identified in the President's Budget for FY 2003 for operations or for acquisition of back-up generation
- 2) Obtain authorization and appropriation for the Corps of Engineers and/or other

agency to:

- Continuc operation of the current barrier and monitoring of its operation and ٠ acquire land for the installation of a second, more permanent barrier. The eurrent authorization of the Corps of Engineers expires in October 2003 and does not include a second barrier or authorization for continued operation.
- Investigate long-term chemical and physical environmentally sound alternatives to prevent the movement of aquatic invasive species to and from the Great Lakes.

Both governments need to consider implementing regulatory controls to prevent introduction of Asian carp via other pathways such as the food and bait fish industries, the aquarium trade, and aquaculture. Other issues that should be considered include establishing regulatory controls to prevent importation of live species of Asian carp, educating the retailers and purchasers of Asian carp for food about the threat of Asian carp to the Great Lakes ecosystem, and discouraging transport of personally-caught bait or water (boat wells, fish lockers) from one water body to another within the Mississippi River-Great Lakes-St. Lawrence River ecosystems.

Before their introduction, no one could have envisioned the full extent of the damage to the Great Lakes ecosystem and its many water-dependent economic sectors caused by zebra mussels. The effects of Asian carp on the Mississippi River system have been well documented by State Agencies and the U.S. Fisb and Wildlife Service. This level of destruction in the Great Lakes would be disastrous. It is absolutely clear that the governments should do everything possible to implement coordinated actions to prevent the introduction of Asian carp to the Great Lakes, thus protecting one of our nation's most vital national resources and the largest freshwater ecosystem on earth.

The Commission is ready to provide assistance within its responsibilities and capabilities in addressing this most urgent matter. We have enclosed, for your information, copies of a letter recently sent by the Great Lakes Fishery Commission to the Appropriations Committees of the US Senate and House supporting funding for a barrier system.

Sincerely,

Hon. Dennis Schumack Chair U.S. Section International Joint Commission

The Rt. Hon. Herb Gray, PC, QC Chair Canadian Section International Joint Commission

Encl.: Letter, Great Lakes Fishery Commission to the Subcommittee on Energy and Water of the US Committee on Appropriations

Attachment 4

Chicago Sanitary and Ship Canal Aquatic Nuisance Species Dispersal Barrier Advisory Panel

Federal	State
U.S. Army Corps of Engineers	Illinois Department of Natural Resources:
- Chicago District	- Illinois Natural History Survey
- Rock Island District	- Department of Natural Resources
- Waterway Experiment Station	- Office of Water Resources
U.S. Fish and Wildlife Service	Illinois Environmental Protection Agency
U.S. Environmental Protection Agency	Illinois Pollution Control Board
- Great Lakes National Program Office	Minnesota Dept. of Natural Resources
- Water Division	Michigan Dept. of Natural Resources
U.S. Geological Survey	Wisconsin Dept. of Natural Resources
- Biological Resources Division	Mississippi Interstate Conservation
U.S. Coast Guard	Resource Association
International	
International Joint Commission	Consulate General of Canada
Great Lakes Fishery Commission	
Regional, Municipal, Industrial & Academic	
Illinois International Port Authority	Illinois-Indiana Sea Grant College Program
Illinois River Carriers Association	Midwest Generation
University of Michigan	Commonwealth Edison
Loyola University	DuPage County Forest Preserve
Great Lakes Sportfishing Council	Great Lakes Commission
University of Windsor	Friends of the Chicago River
Canal Corridor Association	Lake Michigan Federation
City of Chicago Dept. of Environment	Great Lakes Protection Fund
Northeast Midwest Institute	Lewis National University
Material Services Corporation	Fish Pro/Cochran & Wilken, Inc.
Canal Corridor Association	Habitat Solutions
Ecological Monitoring and Assessment	Smith-Root, Inc.
University of Illinois	Garvey International
Metropolitan Water Reclamation District of Greater Chicago	University of Wisconsin Sea Grant Institute

Attachment 5 USACE Prcss Release dated August 12, 2009



U S. Almy Coros of Engineers Chicago District Media Advisory Contact: Lyone Whelan Telephone: (312) 846-5330 E-Mail: lyone.e.whelang@usace.army.col

Army Corps of Engineers to hold press conference to announce increase in barrier operating parameters

Chicago - The L. S. Army Corps of Engineers will host a press conference at 11 a.m. on Wednesday, August 12, 2009 to announce a plannad increase in the operating parameters for the electric fish dispersal barrier in the Chicago Sanitary and Ship Cana) near Romeoville, III. The barrier is designed to deter the passage of invasive species, especially Asian earp, between the Great Lakes and Illinois River watersheats.

The press conference will take place at the Chicago Harbor Lock, 108 North Streeter Drive, Ubicago (on the siver just south of Navy pier). Interested media can also participate via conference call at (888) 622-5357, participant passcode 221560, Slides being used for this press conference will be available at www.lrc.usace.army.mil.

In addition to the Army Corps, participants will include representatives from U.S. Fish and Wildlife Service, Blinois Department of Natural Resources, and the U.S. Coast Guard.

The Corps of Engineers made the decision to increase operating parameters based on the latest, best information available, is eliding results from preliminary genetic water testing obmined July 34° which indicate that Asian carp are closer to the barrier than previously thought. Recent research undertaken at the Corps of Engineers research laboratory indicates that the optimal operating parameters are two volts per inclusions. If Hertz frequency and 6,5 milliseconds pulse rate.

To prepare the barrier for the increase, the Corps of Engineers will begin operational testing of the equipment at 8 n.m. Wednesday, August 12, 2009. Operational testing is expected to be complete by Friday, August 14 but will continue until barrier preparation is finalized. In coordination with the Coast Guard, the Army Corps will being mavigation safety tests at the new operating parameters as early as practicable. The fining of the increase is field to the barrier contractor's ability to change the parameters in a safe manner.

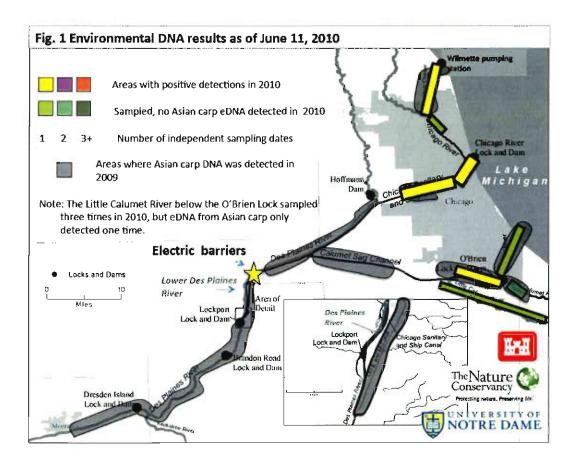
"Unce we received the genetic testing results on July 31", we immediately began making preparations to he able to increase the operating parameters," said Maj. Gen, John Peabady, commander of the Corps of Engineers Great Lakes and Ohio River Division. "The carliest we could make the changes was this Friday, so we used the available time to consult with other state and federal agencies and paramets. It is clear to us that this is the appropriate action."

Attachment 6 2009 and 2010 eDNA Results



Electronic Filing - Received, Clerk's Office, October 8, 2010

Attachment 6 (current eDNA results, with summary of 2009 results)



Attachment 7 USACE Press Release dated September 18, 2009

U.S. Anny Corps of Engineers NEWS RELEASE Contact: Lynne Whelan Telephone: (312) 846-5330 E-Mail: lynne.e.whelan@usace.army.mil Date: September 18, 2009

eDNA testing indicates Asian carp presence less than one mile from electric barriers

(Chicago) -- As part of its ongoing Asian carp monitoring program, the Army Corps of Engineers is continuing to work with the University of Notre Dame to use eDNA genetic testing of water samples to monitor the presence of bighead and silver carp in the Sanitary and Ship Canal, the Des Plaines River, and the I&M Canal.

On Sept. 16, 2009, the university notified the Corps of Engineers that six of 99 water samples taken from the area between the Lockport Lock and the electric barriers tested positive for the presence of silver carp. The northernmost of the positive samples was from an area less than one mile south of the electric barriers. Other recent eDNA results indicate the likely presence of Asian carp in the Des Plaines River north of the barriers and near the confluence of the Des Plaines River and the I&M Canal.

There are no Asian carp north of the barrier on the Chicago Sanitary and Ship Canal. All results from samples taken in the canal north of the electric barrier have been negative. Additional information about the recent sampling efforts is available on the Army Corps' website at <u>www.lrc.usace.army.mil</u>.

"The Army Corps does not intend to alter the operating parameters of the barriers based on this new sampling information," said Col. Vincent Quarles, commander of the Army Corps of Engineers, Chicago District. "We are confident that the barriers are now operating at the optimal setting needed to deter both adult and juvenile fish."

The electric barrier system in the Chicago Sanitary and Ship Canal reduces the risk of Asian carp migrating into the Great Lakes along the most direct pathway, but other pathways do exist and need to be addressed.

The Des Plaines River is one such known potential by-pass to the electric barrier. In the event of heavy rainfall, it is possible for water from the Des Plaines to overflow into the Sanitary and Ship Canal north of the barrier location. This can potentially transfer nuisance species into the canal.

"The Corps of Engineers is already investigating potential by-passes to the barrier system, and as part of that study will work closely with our federal, state and local partners to identify workable solutions and develop conceptual designs," Quarles said. "At this time we don't have any authority that would allow us to construct any preventive measures, but we are continuing to investigate other options within existing Corps authorities."

Attachment 8



Illinois Department of **Natural Resources**

One Natural Resources Way Springfield, Illinois 62702-1271 http://dnr.state.it.us Pat Quinn, Governor Marc Miller, Director

Office of Water Resources • 2050 West Stearns Road • Bartlett, Illinois 60103

PUBLIC NOTICE

PROPOSED ASIAN CARP BARRIER PARASITIC STRUCTURES ON CHICAGO SANITARY AND SHIP CANAL IN WILL COUNTY BY THE U.S. ARMY CORPS OF ENGINEERS

The Chicago District of the U.S. Army Corps of Engineers, 111 N. Canal Street, Suite 600, Chicago, Illinois 60606, has applied for a permit from the Illinois Department of Natural Resources, Office of Water Resources to authorize the installation of parasitic structures at the Aquatic Nuisance Species Dispersal (Asian Carp) Barriers IIA and IIB. The barriers are located on the Chicago Sanitary and Ship Canal between river miles 296.2 and 296.4 just upstream (north) of 135th Street (Romeoville Road) near Romeoville, Illinois. This notice is being sent pursuant to state rules for construction in public waters.

The purpose of the parasitic structures is to control the electrical field produced by Barriers IIA and IIB, and prevent the electrical field from extending outside the immediate vicinity of the barriers. The parasitic structures will be installed on the bottom of the Canal. They will consist of steel frames supporting a wire rope mesh. Each of the five structures will span the width of the Canal (156 ft.) and will be 56 ft. across. The steel frames will be supported by 2 ft. high concrete blocks. The total height of the structures is 4 ft. 8 in. above the Canal bottom. The low pool water depth of the Canal at this location is 19.3 ft., which leaves 14.6 ft. of water depth after installation of the structures. No dredging is proposed as part of this project. The proposed activity is part of the on-going effort to prevent the spread of the invasive Asian Carp from the Mississippi River watershed to the Great Lakes.

The project site is located in the Southwest Quarter of Section 35, Township 37 North, Range 10 East of the Third Principal Meridian in Will County. On the back of this public notice is a project location map.

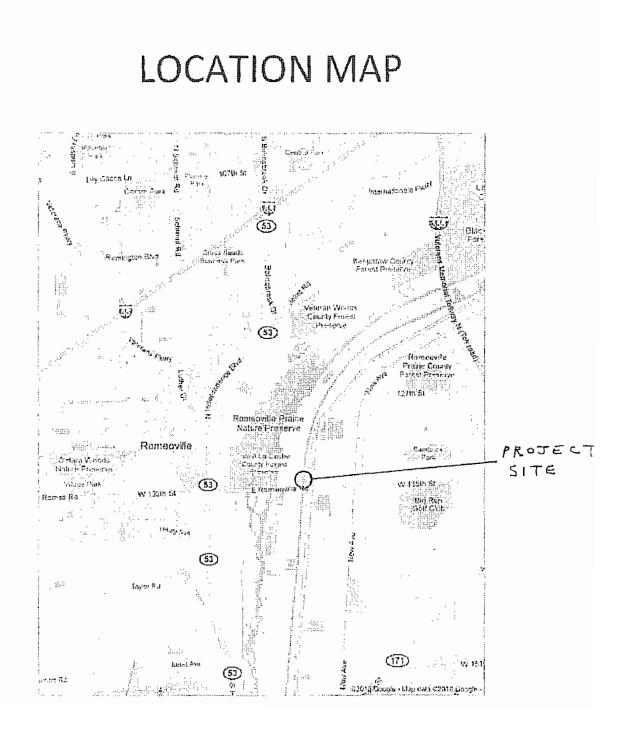
Plans for the work may be seen by appointment at the Northeastern Illinois Regulatory Programs Section office, 2050 West Stearns Road, Bartlett, Illinois 60103. Inquiries and requests to review the plans may be directed to Gary Jereb of the Bartlett Office at 847/608-3100, extension 2025. You may also contact Lynne Whelan of the U.S. Army Corps of Engineers at 312/846-5330.

Review of this project will be limited to the following issues: 1) Any obstruction to, or interference with the navigability of the canal: 2) Any encroachment on the canal; and 3) Any impairment of the rights, interests or uses of the public on the canal or in the natural resources thereof.

You are invited to send written comments regarding the project to the IDNR/OWR Bartlett Office by August 9, 2010.

July 19, 2010

Attachment 8 (Cont.)



Attachment 8 (Cont.)

Explanation of Parasitic Structures from USACE (Chuck Shea, USACE, personal communication):

The parasitic structures are a safety feature. They are designed to control the extent of the electric field generated by the barriers. We want to make sure the electric field is focused over the area where we want to deter fish, but doesn't spread farther upstream or downstream than is necessary to deter fish. The principle behind the parasitic structures is basic. By placing the structures, we are putting a large amount of metal surface area near the edges of the barriers. These metal structures will absorb electricity and limit how much electricity moves beyond the structures in the canal water.

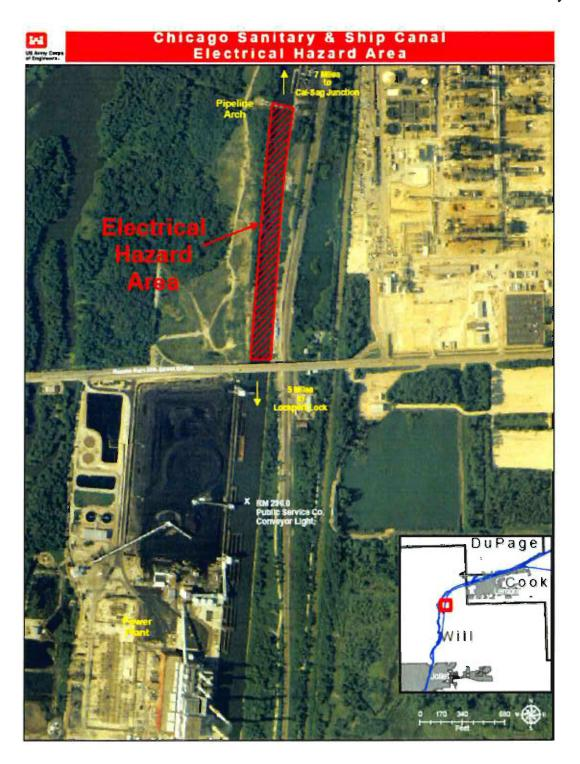
USACE is planning to install three parasitic structures downstream of Barrier IIA, between Barrier IIA and Barrier IIB, and upstream of Barrier IIB. These are designed to control the electric fields from both barriers. The parasitic structures themselves are essentially large metal frames (see Drawing S-09) with steel cables strung back and forth over the framework. Drawing S-12 shows how the cables are connected to the frames. Unfortunately, I don't have a drawing showing an entire frame with cables on it. Hopefully, you can get a sense of the design from S-12 though. (I could send you a photo once we have one fully fabricated.) Stringing cables provides more metal surface area than having one large metal plate.

The parasitic structures will be placed on concrete supports on the bottom of the canal. The top of the structures will be approximately 5 feet above the canal bottom. This will place them more than 5 feet below the authorized navigation depth in the channel.

The structures are more effective at controlling the electric field extent when they are connected to each other to "surround the barriers". This will be done by running cables between the three structures. The cables will run through the rock walls in lined diagonal borings and only be exposed in the canal within the bottom 5 feet of the water column. On land the cables will run through manholes and ductbanks.

Electronic Filing - Received, Clerk's Office, October 8, 2010

Attachment 9 Location of Barrier Zone in Relation to Midwest Generation's Will County Station



Attachment 10 (highlight added)

Dispersal Barrier Advisory Panel Meeting Notes June 15, 2010 Chicago, Illinois

Attendees: Phil Moy, WI Sea Grant; Scudder Mackey, Habitat Solutions; Sandra Morrison, USGS; Beth Murphy, USEPA-GLNPO; Greg Morris, USCG-MSU Chicago; LCDR Sean Brady, USCG-MSU Chicago; Christina Haska, GLFC; Bill Horns, WIDNR; Greg Conover, MICRA; Steve Shults, ILDNR; Sam Finney, USFWS; Pam Thiel, USFWS; Rob Simmonds, USFWS; Vic Santucci, ILDNR; Greg Sass, INHS; Dan Thomas, GLSFC; Blake Ruebush, INHS; Sarah Sinovic, Shedd Aq.; Mariah Shaver, Shedd; Melanie Napolean, Shedd; Laura seanan, Council of GL Governors; David Naftzger, CGLG; Felicia Kirksey, USACE-Chicago; Col. Vince Quarles, USACE-Chicago; Vic Serveiss, IJC; Mark Burrows, IJC; Kim Israel, IEPA; Rob Sulski, IEPA; Daniel Injerd, IDNR-OWR; Mike Cox, USACE-Rock Island; Lynne Whelan, USACE-Chicago; Sarah gross, USACE-Chicago; Mark Cornish, USACE-Rock Island; Claire Madsen, EIMCO; Jon Svendsen, U of Minnesota; Molly Sapacapan, INHS; Stephanie Liss, INHS; John Quail, Friends of the Chicago River; Joel Brammeier, Alliance for the GL; Pat Carey, City of Chicago; Lindsay Chadderton, TNC; Karen Hobbs, NRDC; Julia Wozniak, Midwest Gen; Lisa Friede, CICI

After a welcome and introductions around the room Phil Moy announced the RCC has proposed the formation of a stakeholders work group and that this may chart a new role or path for the Barrier Advisory Panel. The stakeholders group would likely formalize membership of a Barrier Panel-like body and formally expand the role of the work group to include the entire Chicago Area Waterway not just the barriers.

Chicago District Update - Col. Quarles

The Corps intends to improve outreach with stakeholders in part by making some changes to the website.

There has been a 30% increase in the size of the District since 2008.

Col. Quarles has rearranged the management of the barrier project; it's just getting too big for one person to handle all aspects of the effort. Felicia Kirksey is the District Program Manager for AIS Chuck Shea will handle the barrier Scott Kozak will handle the efficiency study Kelly Baerwaldt will handle monitoring Ron Barkley will handle safety Shamel Abu El Seoud is in charge of operations and Dave Wethington is in charge of the Interbasin Study

The Barrier IIB building is going up. It is larger than the IIA building because all of the electrodes wil be enclosed. The electronics should be installed by fall of 2010.

Once construction is complete safety testing will begin. They will use the IIA protocol for IIB. A rotenone treatment may be necessary during the safety testing. The goal is to have IIB up and running in time for the next IIA maintenance cycle. This schedule is a full year sooner than originally planned.

Col. Quarles expects to get Barrier I upgraded by 2013. Right now they have authority but no funding. The design will be similar to IIB.

<u>Optimum voltage testing</u> The tank test is done. The flume test report is not in.

Monitoring

We need to know what's out there. The eDNA testing will transition to the Corps and local labs. We ned to understand what eDNA can do for us.

Joel Brammier - Will the capacity to run the analyses be increased?

Yes, up to 120 samples per week. We want to be able to afford it.

<u>Efficacy</u>

Several interim reports are now available. Report I was the emergency measures and potential for bypasses. II is the voltage study. III is the structural options for carp prevention (closing the locks) and IIIA is a study of the acoustic bubble barrier.

- I. The Des Plaines and I&M Canal. This work is to be done by Oct 28 2010. This includes placing rip-rap in the I&M Canal and building a 6 to 8 foot fence and 2 foot high Jersey wall along 13 miles of the Des Plaines River.
- II. The Voltage Study. The small flume study is done; they're waiting on the report. The large flume study has yet to occur.

Are there any efforts to reduce the population?

That is being taken up by the monitoring group.

What about conductivity? Do the tests at ERDC emulate conductivity in the Canal?

The corps is modeling the impacts on the field. 2-3" long fish were stunned in a recent test.

III. Structural Alternatives. Lock operations will be used in support of rotenone treatments rather than directly for carp control.

IIIA. This report recommends placement of an acoustic bubble barrier below the Brandon Road Lock. This technology uses lights and sound to guide fish to an alternative route. The demonstration project will cost about \$15 million.

<u>GLMRIS – The Great Lakes Mississippi River Interbasin Study</u>

Chicago will be the early focus of the study, then the Corps will examine the broader GL basin connections. This is expected to be a 5-7 year study. The Corps expects to convene a stakeholder meeting in August.

Joel Brammeier - Does the Corps have sufficient funds for the task?

Yes

Will you contract out the work?

Maybe

Dave Naftzger – The time frame for the project seems long. Do you need staff? How can we help?

There will have to be a full EIS. We want o be certain we get it right.

You need to look at the dynamics of the waterways. To know what is happening with rainfall etc. Sam Finney – Will there be a bubble barrier across the main channel at the electric barrier? It will probably need a multiple beam approach.

The Brandon Road site addresses the Des Plaines River and the Canal and allows for testing.

Scudder Mackey – We need the interbasin study/project. Existing information is available; the Corps doesn't need to start at zero.

The project will address the long-term solution

These efforts should not be sequential, but rather parallel.

We will seek out that information

Phil Moy – Much effort is focused exclusively on Asian carp, we must keep in mind that we are trying to stop AIS from both directions.

The Regional Coordination Committee - Bill Bolen, USEPA

The members of the RCC have a regional authority, a mandate that involves the canal or control funding that can be applied to the Asian carp prevention effort. There has been lots of litigation in the past. New members have indicated their interest in joining; they will be on one or more of several workgroups.

A new framework was issued in June; it involves \$3.8 million in new money. It will support commercial fishing and address other vectors.

The 2011 framework will be available in July or August.

The USEPA awarded a \$1 million gran to University of Notre Dame for more eDNA work.

There will be a more robust role for the Barrier Panel to support the RCC.

Monitoring and Rapid Response Work Group - Vic Santucci, ILDNR

The WG developed a monitoring plan and actions. There is an active monthly netting program underway. We updated the rapid response plan and identified specific triggers for action. The group also assessed the risk of Asian carp beyond the barrier.

We are doing lots in the field. In Feb & Mar we undertook electrofishing and netting in the Canal. Using eDNA results as a guide, we did electrofishing and netting in the North Shore

Channel. We initiated a rotenone operation on the Little Cal River at O'Brien that involved treatment of about 2.6 miles of river, plus electrofishing and netting.

We currently have crews on Bubbly Creek and the South Branch doing electrofishing and netting.

This summer we will implement the fixed site plan that includes 5 sites for electrofishing and netting on a weekly basis. We are developing a plan for eDNA sampling that will be finalized in about a month and will include effort on the Des Plaines River. Risk Assessment of Asian carp upstream of the barrier is ongoing.

We will have a radio telemetry study headed by Kelly Baerwaldt (Corps). It involves tagging Asian carp and releasing them below the barrier.

What about fish getting through the barrier?

We will set up testing for that.

We need to determine the presence and abundance of small fish. Need to figure out how to sample.

Environmental DNA – Lindsay Chadderton, TNC

Lindsay reviewed the sampling procedure and analysis. In 2009 UND took 1000 samples and analyzed 950. They made multiple sampling trips in some areas and left others untouched. They had multiple positive tests below the barrier, above the barrier below O'Brien Lock and in other areas on a single date.

They have taken 585 samples since March 31 on the North Shore Channel, South Branch, near O'Brien and on the Little Calumet River. There is a small gap on the North Branch. They had 1 positive near O'Brien Lock, 1 positive in the North Shore Channel and 8 positives in the South Branch. They also had one positive under the Lakeshore Drive bridge near Navy Pier.

The last positive BH samples was taken Nov 23; the last positive Silver sample was taken Mar 23.

125 samples were taken May 27 from Chicago Lock down the canal.1 + under Lakeshore Drive; 4+ near Bubbly Creek and 3+ farther down the system = all for silver carp.

The strength of the evidence varies from strong to weak, with a strong indictor being many positive eDNA tests plus a physical specimens or visual observation. A weak result would be a single positive test with no verification.

False Positives and Alternative Pathways

False positives – there is stringent QAQC in the field and the lab including blind samples, contamination controls, tests for related species. There has been no evidence of false positives. Alternative Pathways

Several alternative pathways have been suggested – bilge, ballast, dead fish, waterfowl, sewage. But when we lok at the broader pattern of positive tests the DNA exists in areas where ships don't go like the I&M Canal, the North Shore Channel and the Des Plaines River. The UND crew has never seen a dead Asian carp on the Canal.

UND will be making a transition, handing off eDNA testing to the Corps. The last contract sample was taken May 27th. There will be two transition trips in June. They will do duplicate sample runs at the end of June.

Next Steps

They want to take larger water samples and do a calibration study to examine the % or positive tests and relate them to fish abundance. They want to do a decomposition study examing how long dead fish emit detectable DNA. And they want to determine temperature and flow effects on detection rates.

The new EPA grant will support work in Lake Erie and Michigan tributaries.

Col. Quarles - thank you

Joel B. - Are standard operating manual available?

They will be

- What about the main channel and south branch positives? The results need to be clearer and more quickly communicated.

Col. Q. - Why are the number of hits important?

Joel B. - It relates to the strength of the signal. It's all about the number of hits. How did they get there? On the Corps website it was shown as a positive in the reach rather than multiple positives.

Joel B. - Who will analyze the data? We want detailed, raw data

Flowing vs still water makes a difference. Was the boat moving with the current? Were there outflows? Was it dry weather or wet weather?

All sampling events were done in dry weather. There is no surface flow in the cal-sag. In the CSSC the trip was up to downstream with no visible flow.

Mark Burrows – What about the population in the park pond? Could it be a source of DNA? The DNA probably breask down faster in the canal than in the lab (6-48h).

Dave N. – what will be the process when the Corps takes over?

The water will be filtered in Chicago and the filter paper will be sent to ERDC.

Operation Pelican – Steve Shults, ILDNR

The most recent rotenone operation was triggered by a single positive DNA finding above the barrier as agreed upon by the MRRWG.

The operation gave us a standing stock estimate in the Little Cal. We would capture and remove any Asian carp and be able to correlate capture with traditional gear and actual abundance.

They wanted to complete the operation before Memorial Day and there was zero tolerance for staining recreational boat hulls. This was a concern due to the presence of several area marinas. Tracer dye was used to measure the movement of the treatment plume.

The 8-day operation involved similar partners as in the December operation. The reach treated ran from O'Brien Lock to Beaubien Woods and the Grand Cal River. Electrofishing and netting extended down to the ACME beud.

No Asian carp were seen or captured in the netting operation. Electrofishing for four 30-mnue runs captured 28 species.

The flow varied during the treatment from 1000 cfs to -1000 cfs (backflow). There was also mixed flow up and downstream.

There was a greater effort to count and weight fish. Including the fish netted downstream there was 133,820 lbs. Fish in the rotenone area comprised 38 species, 20,549 individuals totaling 97,720 pounds = \sim 650lbs/acre. No Asian carp were seen or collected.

Divers ran six transects; not a lot of fish were on the bottom, maybe 20-25 fish per transect. Challenges included multiple landowners, changing flow and health and safety – storms. Overall it was a successful operation. Improvements – need better communication, training and briefing.

Invasion Control Work Group – Felicia Kirksey, Corps

Goals of the project – impede the migration of Asian carp and prevent establishment. Identify actions for control – a long term strategy. Provide independent expertise to support the RCC. They have an MOU and have compiled a list of tools. They will develop a strategic action plan and will consult with advisors.

Monitoring – Julia Wozniak, Midwest Gen

For the last 30 years monitoring of the waterway has taken place 2x/month. Electrofishing takes place at 21 stations in the Lockport, Brand Road and Dresden Island pools. In May 6 bighead were captures at the mouth of Jackson Creek, 18 miles downstream of the barrier.

The fish were 15 to 32 pounds. The DNR was notified and no other Asian carp were found. The monitoring also determined that fish were becoming reestablished in the Lockport Pool below the barrier. The same species are present but in lower numbers.

How big were the fish?

Larger than in 2005.

Did they have eggs?

Don't know.

Carp Framework Research - Sandra Morrison, USGS

Sandra quickly reviewed the projects about to get underway or already underway at USGS in support of the Carp Control framework.

Biological Control – Attractant Pheromones; working with the Hammond biological station and the GLFC lamprey control program

Risk Assessment – Assess suitability of tributaries as spawning habitat for Asian carp. Using live larvae to determine length of river needed for habitat suitability.

Assess risk of establishment based on available food resources – examining bighead feeding habits; pelagic zooplankton, detritus, algae. Try to understand the interaction of Asian carp and bluegreen algae; could blooms be enhanced?

Oral Delivery of Chemicals – ID possible toxicants and delivery mechanisms such as micromatrix technology for existing toxicants. Determine registration requirements for toxicants. The work will examine potential delivery sites for toxicants including gills, skin, GI tract.

Physical Control – Help with the assessment of the problem of interbasin transfer including flooding from the Des Plaines River, groundwater migration, mapping of groundwater flow and fractures and examining Asian carp life history.

Another aspect of physical control involves the use of seismic technology to diver or kill Asian carps. Hitting the fish with strong underwater sound waves could cause immediate and delayed mortality.

Sound and electricity may adversely affect the viability of Asian carp eggs as they drift downstream from spawning areas.

All these projects will help in the control and management of other AIS as well. Are the reports posted?

Yes, at the Columbia Research Center

Bubble Barriers – Blake Ruebush

Blake shared his results from 2009 and plans for work this summer.

The system cycles through sound from 500 to 2000 Hz. Most native fish hear sound between 0 and 500 Hz.

The speakers and light point downstream into the bubble curtain. 1099 fish comprising 33 species were captured upstream of the barrier and placed downstream of the barrier. 141 silver carp from the Illinois River ranging from 257 to 665 mm long were tagged abd placed downstream of the barrier.

There were 33 recaptures of fish that made it back upstream – bluegill, gizzard shad, largemouth bass, and common carp. No silver carp were found upstream.

2010 – The creek is flooded right now. They need the depth to be 1m to do the work. To remove fish they use a backpack shocker, hoop nets and angling. The will estimate sampling efficiency using a depletion estimate doing three electrofishing runs on each side of the creek.

The will test the response to the barrier in both the on and off settings in 1-day trials. They will let fish accumulate below the barrier and acclimate over two-week trials.

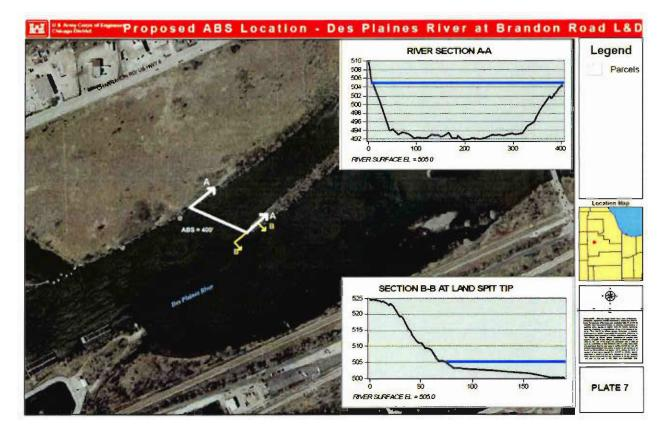
The system is designed to guide fish to an alternative channel rather than blocking their upstream movement.

Does the sound cause the fish to jump? Yes, they may jump over the barrier.
Can you hear the noise? Somewhat on the bank.
Does it affect wildlife? Not at a distance of a meter or more.
Do the speakers need to be close to the bubbles? Flow reversals could affect the effectiveness of the barrier.
GLRI Funding – Beth Murphy, USEPA-GLNPO
Beth described the various federal funding amounts provided for work on Asian carp. University of Notre Dame received a \$999,372 grant for eDNA work.

IL DNR will get \$300,000 for removal of Asian carp above the barrier and an additional \$3 million for removal of Asian carp below the barrier using commercial fishing.

Efforts listed in the framework total \$78.5 million of which \$58.5 were from GLRI. Part of this funding will be used to assess possible sources for DNA including dead fish from barge decks, fish between barges, and CSOs.

Electronic Filing - Received, Clerk's Office, October 8, 2010



Attachment 11 ABS Barrier Plan for Brandon Road Lock and Dam

(Source: Dispersal Barrier Efficacy Study INTERIM IIIA – Fish Dispersal Deterrents, Illinois & Chicago Area Waterways Risk Reduction Study and Integrated Environmental Assessment:

http://www.lrc.usace.army.mil/pao/02June2010_InterimIIIA.pdf